## Lecture 13

Tsunamis John Rundle GEL/EPS 131

## Topics

- Tsunamis
- Generation
- Propagation
- Runup

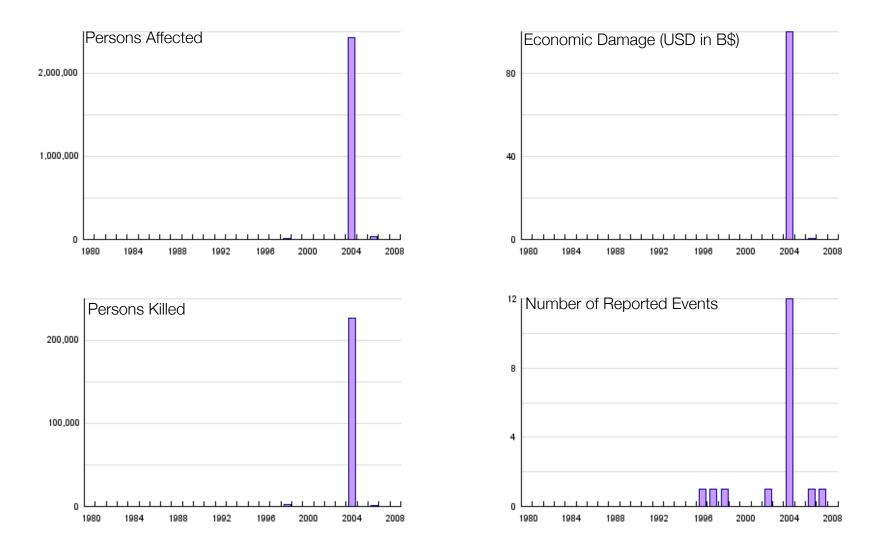
### **Tsunami Animation Links:**

http://serc.carleton.edu/NAGTWorksh ops/hazards/visualizations/tsunami.ht ml



## Global Tsunami Statistics, 1980-2008

http://www.preventionweb.net/english/hazards/statistics/?hid=71



## Global Tsunamis Summary Statistics, 1980-2008

http://www.preventionweb.net/english/hazards/statistics/ ?hid=71

#### Tsunami disasters from 1980 - 2008

#### Overview

No of events:	18
No of people killed:	229,551
Average people killed per year:	7,916
No of people affected:	2,481,879
Average people affected per year:	85,582
Ecomomic Damage (US\$ X 1,000):	10,046,000
Ecomomic Damage per year (US\$ X 1,000):	346,414

#### **Top 10 Disasters Reported**

#### Affected people

Disaster	Date	Affected	(no. of people)
Sri Lanka	2004	1,019,306	
India	2004	654,512	
Indonesia	2004	532,898	
Somalia	2004	105,083	
Thailand	2004	67,007	
Indonesia	2006	35,543	
Maldives	2004	27,214	
Myanmar	2004	15,700	1
Papua New Guinea	1998	9,867	
Malaysia	2004	5,063	1

#### **Killed people**

Disaster	Date	Killed	(no. of people)
Indonesia	2004	165,708	
Sri Lanka	2004	35,399	
India	2004	16,389	
Thailand	2004	8,345	
Papua New Guinea	1998	2,182	1
Indonesia	2006	802	
Somalia	2004	298	
Maldives	2004	102	1
Vanuatu	1997	100	8
Malaysia	2004	80	1

#### **Economic damages**

Disaster	Date	Cost	(US\$ X 1,000)
Indonesia	2004	4,451,600	
Sri Lanka	2004	1,316,500	
India	2004	1,022,800	
Thailand	2004	1,000,000	
Bangladesh	2004	500,000	
Malaysia	2004	500,000	
Myanmar	2004	500,000	
Maldives	2004	470,100	
Kenya	2004	100,000	
Somalia	2004	100,000	

## **Tsunamis: General Facts**

- "Tsunami = Japanese for "Harbor Wave"
- About 80% of tsunamis occur in the Pacific Ocean, but they are possible wherever there are large bodies of water, including lakes.
- They are caused by earthquakes, landslides, volcanic explosions, glacier calvings, and bolides.
- Tsunamis cause damage by two mechanisms:
  - The smashing force of a wall of water travelling at high speed
  - And the destructive power of a large volume of water draining off the land and carrying a large amount of debris with it, even with waves that do not look large."
- In the March 11, 2011 tsunami, victims died from "sandblasting", being battered to death by water-borne debris, drowning, and hyperthermia

### Near Sendai Airport, Japan The Largest Earthquake Since 869 AD in this Region



Image Courtesy NHK

### View of the Tohoku Coastline Sendai Airport at Right



Image Courtesy NHK

## Sendai Airport



Image Courtesy NHK

### July, 2013: Field Trip to Tohoku Coastline On the 4 Meter Seawall Tsunami Barrier



### July, 2013: Field Trip to Tohoku Coastline Remains of the Treeline Barrier



# July, 2013: Field Trip at Onegawa Town Harbor Looking Down on Harbor Area from Hospital Parking Lot (17 Meters above the harbor) Our tour Destroyed bus building

### Onegawa Town

### Destroyed Building from Ground Level, Hospital at Top Right



### **Onegawa Town Hospital Entrance**

The Water was 2 Meters High at the Hospital Entrance (19 meters above the Harbor)



### September 22, 2012, Takenoura, Japan Mr. Shigeo Suzuki and Me



### Mr. Suzuki's Dock is Now Underwater The Entire NorthEast Coast of Japan has Subsided ~1 to 2 Meters



### Takenoura Wonders Whether to Rebuild TheNational TheNational

Arts & Culture

Save this article

Lifestyle

News Business

News » World » Asia Pacific

Sport

#### Villagers in Japan decide whether to rebuild

Mar 11, 2012

🖂 🖶 🍠 Tweet 📊 Share 👰 +1 📑 Recommend 🔤

TAKENOURA, JAPAN // Standing before a small red shrine on a leafy hillside, Shigeo Suzuki looked down towards the expanse of grey, flat concrete that stretched monotonously to the sea.

"This was once my village," he said quietly. "We used to have 60 houses. I was standing on this very spot when the

tsunami came and washed away 58 of them. Only two houses remain," he said.

For Mr Suzuki, 63, a retired government official, the emptiness of Takenoura village in Miyagi prefecture is heartbreaking. Not only was the 120-year-old family home in which he was born washed away, but the community was torn apart.

C ------



Download The National's e-reader from the Apple Store.

Topic Japan earthquake Japan

Available free for a limited time.

To subscribe to our SMS news alerts Etisalat subscribers can send a text to 1110 with the words: The National\*

#### ASIA PACIFIC

India's Kingfisher Airlines labour talks stall

Opinion

Hong Kong's worst boat collision in decades kills at least 36

China's Bo faces long list of criminal charges and expulsion

Australian tensions run high over anti-Islam protest

Short South Korean man arrested for stealing high-heeled shoes

Zheng He's replica ship sailing into the future on wave of past glory

#### MOST VIEWED MOST COMMENTED

 Dubai passenger contracts rare killer virus, in critical condition
Z. Three years jail for men who took turns to rape woman in UAE desert
A. RAK hiker who fell to his death was Emirates pilot
distribute the second of the second of the second sim card is owner's risk
S. Golden rules for climbing RAK's treacherous Stairway

#### POLL Who will be the next US president?

#### Mitt Romney Barack Obama

Find us on Facebook



14,817 people like The National.



Connect: 🖬 📑 👯 Radio: 🚺 Feed: 🔊

>


Catalan independence 'impossible to stop' The Spanish government is already struggling economically and can scarcely afford to deal with rebellious provinces, yet this is the moment when Catalonia, its wealthy northeastern state, has decided to strike off on the road to secession.





### The Human Cost was Staggering September 22, 2012

Fresh Grave Markers Dot the Landscape (Ishinomaki Town)



1 III JADAII IIIIIES					UP LOGIN			
TOKYO (1a.m.) MARKETS 117.97 ¥/\$ (5 p.m.)			NEW	'S			ME DELIVERY	
NEWS	OPINION	LIFE	COMMUNITY	CULTURE	SPORTS	CITY GUIDE	Q	
	NAT	IONAL ASIA PACIFIC	BUSINESS WORLD	REFERENCE COLUMN	S MULTIMEDIA			



Hiroshi Ogasawara, who oversaw the collection of debris from the March 2011 tsunami, carries backpacks that were washed ashore in Natori, Miyagi Prefecture, on Thursday... | KYODO

### Unclaimed school backpacks pulled from 3/11 tsunami debris incinerated

KYODO

SENDAI – Authorities in Natori, Miyagi Prefecture, said Thursday they have begun to incinerate about 3,000 backpacks and other school pupils' belongings washed ashore in the March 2011 earthquake and tsunami after their owners could not be found.

The items, including leather rucksacks, other bags and musical instruments, had been kept at the former site of Yuriage Elementary School after being retrieved by Self-Defense Forces personnel and volunteers raking through tsunami debris in the months following the disaster.

The authorities had held regular viewings of the items and took requests from people wishing to look through them, but received only two such requests since April last year.

The city said it decided to dispose of the items due to diminishing public interest and the lack of a suitable storage facility, with the current site scheduled to be demolished in the near future as part of land rezoning.

Incineration began Wednesday and is scheduled to run through Friday.

#### THE JAPAN TIMES ST THE JAPAN TIMES ON SUNDAY

#### WHAT'S TRENDING NOW

- Tokyo orders SDF to shoot down North Korean missile if threat to Japan
- > Japan's epic samurai dramas are in a tight spot
- The year of Miyazaki Island's fish-eating monkeys
- Olympics minister denies cash-for-favors allegation involving English teacher dispatch agency
- > Japan catches good luck fever 'Setsubun' 2016
- Japanese Odissi dancer masters Indian classical art form
- New calls for reopening talks on U.S. Okinawa base closure emerge after Ginowan elects new mayor
- Why the 'comfort women' statues should stay and continue to disturb

BLOGS

JAPAN PULSE YEN FOR LIVING

FEB 4, 2016 ARTICLE HISTORY

Q CLICK TO ENLARGE



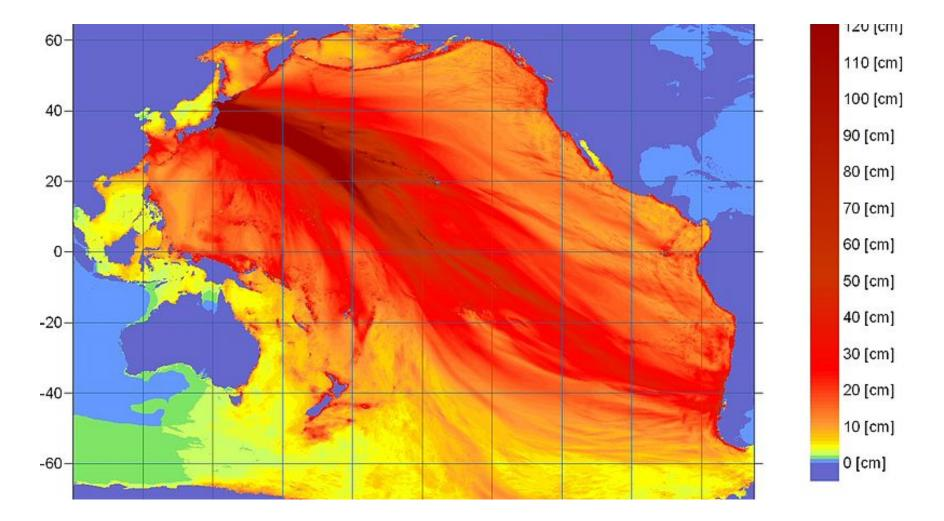
KEYWORDS



A warning from history. Tsunami stone near Aneyoshi, Japan. Carved into its weatherworn rock is a warning - 'Do not build your homes below this point!' - because they would be at risk from floods in a tsunami. The villagers obeyed the ancient warning and the tiny community of just 11 houses and 34 residents were rewarded with survival at a key geographical point. Some of these stones are more than 600 years old (UK Daily Mail Online)

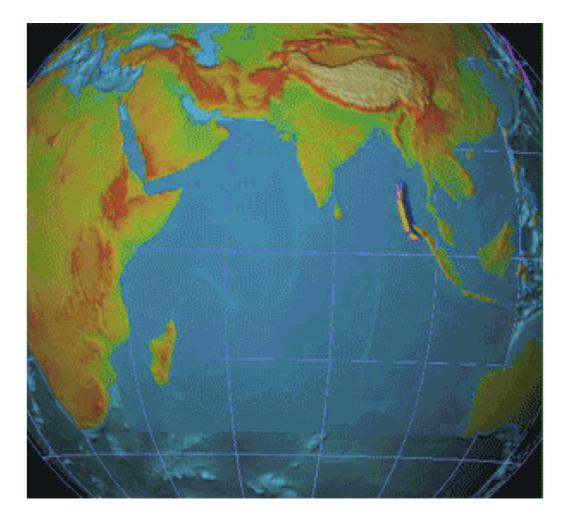
## Tohoku Earthquake (Energy Map)

http://en.wikipedia.org/wiki/2011\_T%C5%8Dhoku\_earthquake\_and\_tsunami



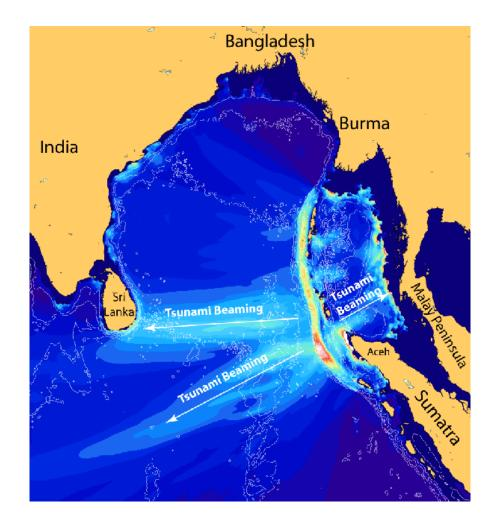
### Sumatra-Andaman Tsunami, December 26, 2004

http://en.wikipedia.org/wiki/File:2004-tsunami.jpg



## **Tsunamis Focus Energy**

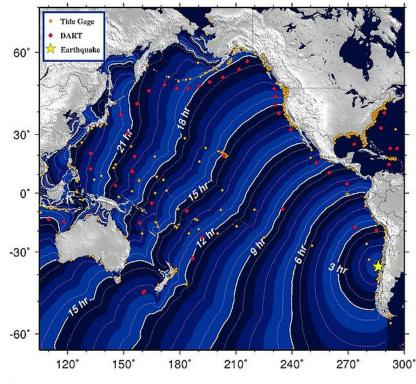
http://walrus.wr.usgs.gov

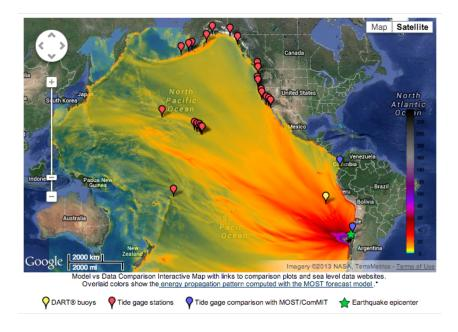


## 27 February 2010 Chile Earthquake

http://en.wikipedia.org/wiki/2010\_Chile\_earthquake

#### Tsunami Travel Times

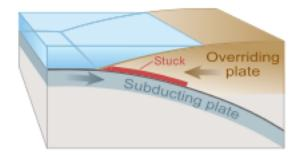


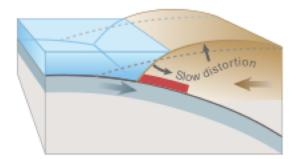


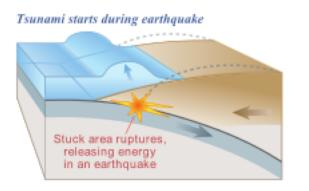
Energy Propagation http://nctr.pmel.noaa.gov/chile20100227/chile20 100227-modeldata.html

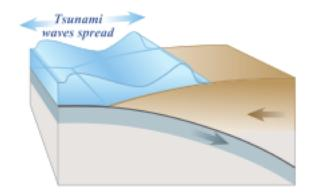
GM7 2010 Feb 27 11:57:25 UTC

## Tsunami Generation from Thrust Earthquakes



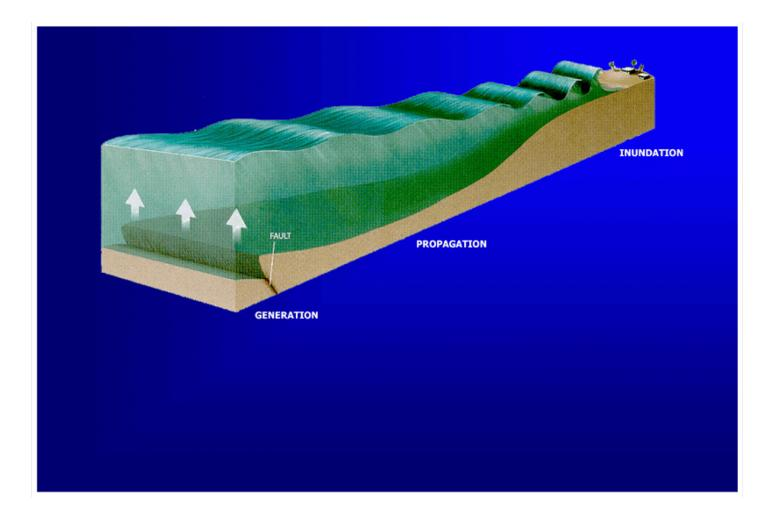






## Model for Tsunami Generation

http://www.ga.gov.au/hazards/our-techniques/modelling/how-do-we-model-hazard.html#



## Tsunami Waves in the Open Ocean

- "Everyday wind waves have a wavelength (from crest to crest) of about 100 metres (330 ft) and a height of roughly 2 metres (6.6 ft).
- However, a tsunami in the deep ocean has a much larger wavelength of up to 200 kilometres (120 mi).
- Such a wave travels at well over 800 kilometres per hour (500 mph)
- Owing to the enormous wavelength, the wave oscillation at any given point takes 20 or 30 minutes to complete a cycle and has an amplitude of only about 1 metre (3.3 ft)
- This makes tsunamis difficult to detect over deep water, where ships are unable to feel their passage."

## **Tsunami Propagation near Shore**


- "As the tsunami approaches the coast and the waters become shallow, wave shoaling compresses the wave and its speed decreases below 80 kilometres per hour (50 mph).
- Its wavelength diminishes to less than 20 kilometres (12 mi) and its amplitude grows enormously.
- Since the wave still has the same very long period, the tsunami may take minutes to reach full height.
- Except for the very largest tsunamis, the approaching wave does not break
- Rather it appears like a fast-moving tidal bore."



- "Some meteorological conditions, such as deep depressions that cause tropical cyclones, can generate a storm surge, called a meteotsunami
- These can raise tides several metres above normal levels.
- The displacement comes from low atmospheric pressure within the centre of the depression.
- As these storm surges reach shore, they may resemble (though are not) tsunamis, inundating vast areas of land."

## Tsunami "Runup"

- "When the tsunami's wave peak reaches the shore, the resulting temporary rise in sea level is termed 'run up'.
- Run up is measured in metres above a reference sea level.
- Run up is the height reached by the wave on shore above sea level
- A large tsunami may feature multiple waves arriving over a period of hours, with significant time between the wave crests.
- The first wave to reach the shore may not have the highest run up."



## Tsunami Speed and Runup

http://en.wikipedia.org/wiki/Tsunami

 Tsunami speed c depends upon ocean depth as:


$$c = \sqrt{gH}$$

where c is speed, g is surface acceleration of gravity, and H is ocean depth

- Tsunamis are detected in the open ocean by DART buoys (next slide)
- Tsunami wave heights in shallow and deep water are related by:

$$\frac{h_s}{h_d} = \left(\frac{H_d}{H_s}\right)^{1/4}$$

where *H* is water depth, and *h* is wave height, *d* denotes deep water and *s* denotes shallow water.

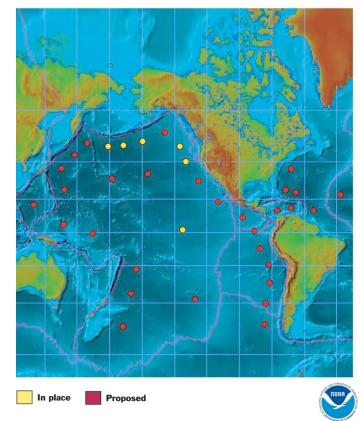


### Current Tsunami Warning System

Earthquake-Magnitude-Based Tsunami Warnings DART: Deep ocean Assessment and Reporting of Tsunamis (NOAA's PTWC)

Mw less than 6.5 (Mw: Moment Magnitude)	Earthquake Message Only
Mw 6.5 to 7.5	Tsunami Information Bulletin
Mw 7.6 to 7.8	Regional Tsunami Warning
Mw > 7.8	Expanding Warning / Watch
Confirmed Teletsunami	Pacific-Wide Warning






Unfortunately,

- 1. Earthquake magnitude is not a good indicator of a resulting tsunami;
- 2. DART system has inherent delays of as long as 60 minutes
- 3. Seismic Mww estimates require at 20 minutes or more from the W phase

## Tsunami "Drawback"

- "All waves have a positive and negative peak, i.e. a ridge and a trough.
- In the case of a propagating wave like a tsunami, either may be the first to arrive.
- If the first part to arrive at shore is the ridge, a massive breaking wave or sudden flooding will be the first effect noticed on land.
- However if the first part to arrive is a trough, a drawback will occur as the shoreline recedes dramatically, exposing normally submerged areas.
- Drawback can exceed hundreds of metres, and people unaware of the danger sometimes remain near the shore to satisfy their curiosity or to collect fish from the exposed seabed."



- "A typical wave period for a damaging tsunami is about 12 minutes.
- This means that if the drawback phase is the first part of the wave to arrive, the sea will recede, with areas well below sea level exposed after 3 minutes.
- During the next 6 minutes the tsunami wave trough builds into a ridge, and during this time the sea is filled in and destruction occurs on land.
- During the next 6 minutes, the tsunami wave changes from a ridge to a trough, causing flood waters to drain and drawback to occur again.
- This may sweep victims and debris some distance from land. The process repeats as the next wave arrives."

## Other Tsunami Mechanisms

- "In the 1950s, it was discovered that larger tsunamis than had previously been believed possible could be caused by giant submarine landslides.
- These rapidly displace large water volumes, as energy transfers to the water at a rate faster than the water can absorb.
- Their existence was confirmed in 1958, when a giant landslide in Lituya Bay, Alaska, caused the highest wave ever recorded, which had a height of 524 metres (over 1700 feet).
- The wave didn't travel far, as it struck land almost immediately.
- Two people fishing in the bay were killed, but another boat amazingly managed to ride the wave.
- Scientists named these waves megatsunami.
- Scientists discovered that extremely large landslides from volcanic island collapses can generate megatsunamis that can cross oceans."

### Tsunamis are Quantified by Intensity and Magnitude

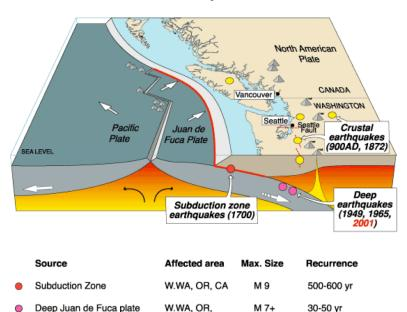
- Intensity scales are used routinely to measure the intensity of tsunami.
- They were first proposed by Sieberg and Ambraseys scale, and used in the Mediterranean Sea, and by Imamura and Iida, used in the Pacific Ocean, later modified by Soloviev
- The intensity is specified mathematically by the average wave height along the coast for each specified location
- This scale, known as the Soloviev-Imamura tsunami intensity scale, is used in the global tsunami catalogues compiled by the NGDC/NOAA
- Magnitude scales, as in earthquakes, measure the energy of the tsunami rather than its local effects
- The first scale that genuinely calculated a magnitude for a tsunami, rather than an intensity at a particular location was proposed by Murty & Loomis based on the potential energy.
- Abe introduced the tsunami magnitude M<sub>T</sub> scale which depends on the maximum tsunami-wave amplitude (in m) measured by a tide gauge at a distance R from the epicentre.
- The equation has constants a, b & D that are used to make the M<sub>T</sub> scale match as closely as possible with the moment magnitude scale.[30]

## Cascadia Earthquake and Tsunami January 26, 1700 AD ~2100 hrs

http://en.wikipedia.org/wiki/1700\_Cascadia\_earthquake

Crustal faults

- The 1700 Cascadia earthquake was a magnitude 8.7 to 9.2 megathrust earthquake that occurred in the Cascadia subduction zone on January 26, 1700.
- The earthquake involved the Juan de Fuca Plate underlying the Pacific Ocean, from mid-Vancouver Island in British Columbia, Canada, south along the Pacific Northwest coast as far as northern California, USA.
- The length of the fault rupture was about 1,000 kilometers with an average slip of 20 meters.
- The earthquake caused a tsunami that struck the coast of Japan, and may also be linked to the Bonneville Slide.



WA, OR, CA

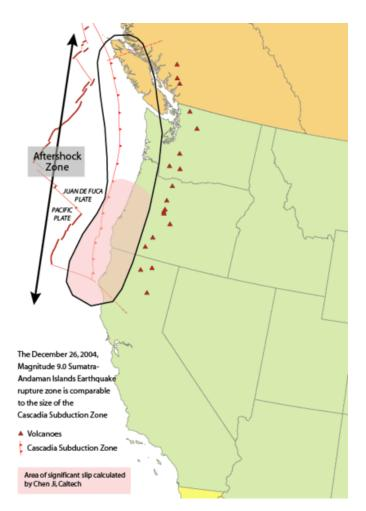
M 7+

Hundreds of yr?

#### Cascadia earthquake sources

## Great Earthquakes in the Pacific NW

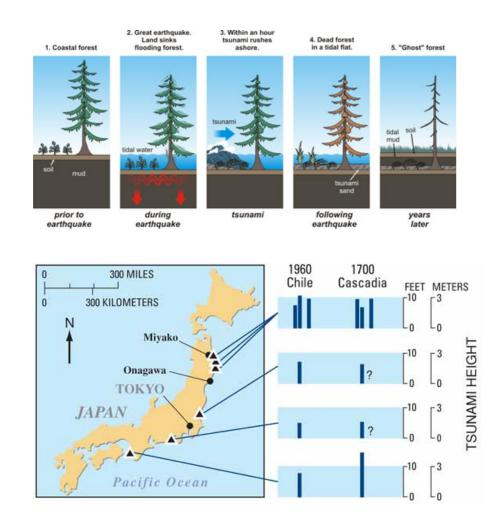
http://en.wikipedia.org/wiki/1700\_Cascadia\_earthquake




Great Earthquakes				
estima	interval			
2005 source <sup>[9]</sup> \$	(years) ¢			
about 9 pm, Janu	780			
780-1190 CE	880-960 CE	210		
690-730 CE	550-750 CE	330		
350-420 CE	250-320 CE	910		
660-440 BCE	610-450 BCE	400		
980-890 BCE	910-780 BCE	250		
1440-1340 BCE	1150-1220 BCE	unknown		

## Evidence for M9 Cascadia Earthquake

http://en.wikipedia.org/wiki/1700\_Cascadia\_earthquake http://www.usgs.gov



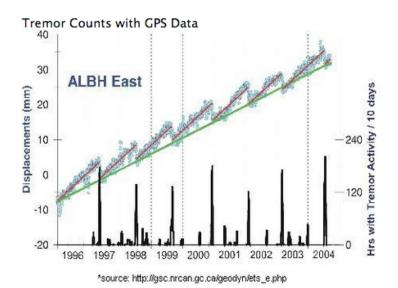


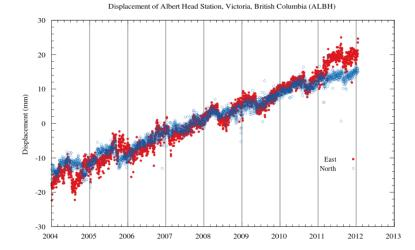
- Suddenly drowned Cascadia forests, sometime between end growing season 1699 AD, and beginning of growing season 1700 AD
- An "Orphan Tsunami" in Japan

## The Clock May be Ticking...

http://en.wikipedia.org/wiki/Episodic\_tremor\_and\_slip

- Episodic tremor and slip (ETS) events are characterized by non-earthquake seismic rumbling, or tremor, and slow slip along the plate interface.
- Nonvolcanic, episodic tremor was first identified in southwest Japan in 2002.
- The Geological Survey of Canada coined the term "episodic tremor and slip" to characterize observations of GPS measurements in the Vancouver Island area.
- Slow slip and tremor have been detected in other subduction zones around the world, including Japan and Mexico, but not in the Hikurangi Subduction Zone.
- Every five years a year-long quake of this type occurs beneath the New Zealand capital, Wellington. It was first measured in 2003, and has reappeared in 2008 and 2013.





## Cascadia (Simulation)

http://serc.carleton.edu/NAGTWorkshops/hazards/visualizations/tsunami.html

